

Road Running Technical Council USA Track & Field Measurement Certificate



Name of the course Run Rockaway Beach RTC Marathon 4-Loops Distance 42.195 km					
Location (state) NY (city) Queens					
Гуре of course: Road Race					
Measuring Methods: Bicycle					
Measured By James Gusmer, 156 W. 56th St., New York, NY 10019, jgusmer@nyrr.org, 703-346-8196					
Race Contact Jim McVeigh, Rockaway Park, NY, rockawaytc@gmail.com, 917-225-2095					
Date(s) when course measured: 11/08/2024					
Number of measurements of entire course: 2 Course Configuration: loop					
Elevation (meters above sea level) Start 3.96 Finish 3.96 Lowest 2.44 Highest 5.49					
Straight line distance between start and finish <u>Om</u> Drop <u>0.00</u> m/km Separation <u>0.00</u> %					
Type of surface: Paved 100 % Dirt 0 % Gravel 0 % Grass 0 % Track 0 %					
Effective date of certification: November 24, 2024 Certification code: NY24043DNB					
Note to Race Director: Use this Certification Code in all public announcements relating to your race.					

Be It Officially Noted That

Based on examination of data provided by the above named measurer, the course described above and in the map attached is hereby certified as reasonably accurate in measurement according to the standards adopted by the Road Running Technical Council. If any changes are made to the course, this certification becomes void, and the course must then be recertified.

Verification of Course --- In the event a National Open Record is set on the course, or at the discretion of USA Track & Field, a verification measurement may be required to be performed by a member of the Road Running Technical Council. If such a remeasurement shows the course to be short, then all pending records will be rejected and the course certification will be cancelled.

This certification expires on December 31 of the year: 203

AS NATIONALLY CERTIFIED BY:

Date: November 29, 2024

Diana Bean - USATF/RRTC Certifier - 180 W. Lake Road, Brackney PA 18812 (607) 240-9858 - dbean0120@gmail.com

B 125 St

B 124 St

2M

15K

START

≅ //13M

1st Loop Landmarks 2nd Loop Landmarks

1S 60T 8

= 1S S6 8

1S 46 8

1S 52 8

Run Rockaway Beach RTC Marathon 4-Loops

42.195 KM - Queens, NY

4 LOOPS: All on boardwalk 1 Loop = 10.54875 KM

2 Loops = 21.0975 KM (Half Marathon)

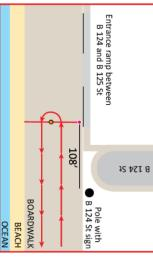
3 Loops = 31.64625 KM

4 Loops = 42.195 KM (Full Marathon)

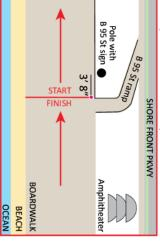
Full width of boardwalk - street-side railing to beach-side benches. ROAD USE (shortest possible route within these)

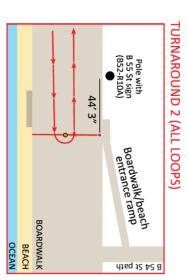
Full course landmarks for 1st and 2nd loops on next page.

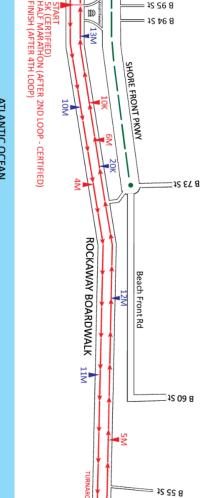
TURNAROUND 1 (ALL LOOPS)



HALF MARATHON (AFTER 2ND LOOP) FINISH (AFTER 4TH LOOP) START







ATLANTIC OCEAN

Through: 12/31/2034 NY24043DNB Effective: 11/24/2024 **USATF Certificate**

Run Rockaway Beach RTC Marathon 4-Loops - Landmarks

All landmarks described from the runner's perspective as the course is run.

START/FINISH

On Rockaway Boardwalk at Beach 95th St, even with west edge of entrance ramp railing; also 3' 8" before/east of pole on right with B 95 St sign.

40.583361, -73.815722

Note: Races may use boardwalk entrance ramp for actual start/finish. Measurement taken from boardwalk to ensure operational adjustments will not shorten the course.

1 MILE

On Rockaway Boardwalk, 56' 8" before/east of pole with B 113 St sign, on the right. 40.578694, -73.833389

TURNAROUND #1

On Rockaway Boardwalk, 108' past/west of pole with B 124 St sign, on the right. 40.575278, -73.842806

2 MILE

On Rockaway Boardwalk, 64' 2" before/west of pole with B 115 St sign, on the left. 40.578028, -73.835194

3 MILE

On Rockaway Boardwalk, even with the 2nd black light pole east of B 98 St on the left; also even with the perpendicular edge of La Cevicheria on left.

40.582806, -73.817611

5KM (CERTIFIED)

(Same as START/FINISH landmark) On Rockaway Boardwalk, even with west edge of entrance ramp railing; also 3' 8" before/east of pole on right with B 95 St sign.

40.583361, -73.815722

4 MILE

On Rockaway Boardwalk, 3' 2" past/east of pole B73-R22A, on the left. 40.586361, -73.800972

TURNAROUND #2

On Rockaway Boardwalk, 44' 3" past/east of pole with B 55 St sign (B52-R10A), on the left. $\underline{40.590278, -73.784333}$

5 MILE

On Rockaway Boardwalk, 70' 5" past/west of pole B52-R05B, on the right. 40.589333, -73.787333

6 MILE

On Rockaway Boardwalk, 108' 5" before/east of pole with B 81 St sign, on the right; also in line with the boardwalk entrance on the right.

40.585972, -73.805750

10KM

On Rockaway Boardwalk, 68' 2" past/west of pole with B 84 St sign (B73-R03C), on the right. 40.584972, -73.809556

7 MILE

On Rockaway Boardwalk, 28' 1" past/west of pole with Shore Front Pkwy sign on far right; also just before the handball courts on the right.

40.581167, -73.823611

8 MILE

On Rockaway Boardwalk, 46' past/west of pole with B 122 St, on the right.

40.575917, -73.840889

(TURNAROUND #1 2ND LOOP - SAME AS ABOVE)

9 MILE

On Rockaway Boardwalk, in line with the center of the green and blue noodles on Sandpiper Playground on the left. 40.580056, -73.827417

15KM

On Rockaway Boardwalk, 41' 6" past/east of pole with B 102 St sign, on the left.

40.581639, -73.821722

10 MILE

On Rockaway Boardwalk, 66' 7" before/west of pole with B 84 St sign (B73-R03C), on the right; also 1' 7" east of 10K mark.

40.584972, -73.809528

11 MILE

On Rockaway Boardwalk, 35' 8" past/east of pole with B 62 St sign (B73-R39C), on the left. $\underline{40.588167, -73.791444}$

(TURNAROUND #2 2ND LOOP - SAME AS ABOVE)

12 MILE

On Rockaway Boardwalk, 68' 5" before/east of pole with B 67 St sign, on the right. 40.587361, -73.795472

20KM

On Rockaway Boardwalk, 57' 1" past/west of pole B73-R15C on the right; also in line with the tennis court wall on the right.

40.586139, -73.803444

13 MILE

On Rockaway Boardwalk, 49' 4" past/west pole with B 92 St sign, on the right. 40.583833, -73.813806

21.0975KM (HALF MARATHON - CERTIFIED)

(Same as START/FINISH landmark) On Rockaway Boardwalk, even with west edge of entrance ramp railing; also 3' 8" before/east of pole on right with B 95 St sign.

40.583361, -73.815722

<u>NOTE</u>: Because the main loop is approximately 6.55 miles, every 6th mile mark can be found by measuring 2,923' 3" or 891m backward (opposite of running direction) from the landmarks above

For example, 7M is 2,923' 3" before (opposite of running direction) 1M; 8M is 2,923' 3" before 2M; and so on with all miles. The same is true for each successive loop. 14M will be 2,923' 3" before 8M and 15M will be 2,923' 3" before 9M.

(TURNAROUND #1 3RD + 4TH LOOPS - SAME AS ABOVE)

(TURNAROUND #2 3RD + 4TH LOOPS - SAME AS ABOVE)

FINISH - END OF 4TH LOOP

CERTIFIED LANDMARKS - DROP AND SEPARATION

POINT	ELEVATION (m)	STRAIGHT DISTANCE FROM START (m)	DROP (m/km)	SEPARATION (%)
5K	3.96	0.00	0.00	0.00
21.0975K (HALF MARATHON)	3.96	0.00	0.00	0.00