

Road Running Technical Council USA Track & Field Measurement Certificate



Name of the course Run Rockaway Beach RTC 5K 2024	Distance 5 km
Location (state) NY	(city) Queens
Type of course: Road Race	
Measuring Methods: Bicycle	
Measured By James Gusmer, 156 W. 56th St., New York, NY	10019, jgusmer@nyrr.org, 703-346-8196
Race Contact Jim McVeigh, rockawaytc@gmail.com 917-22	5-2095
Date(s) when course measured: 11/08/2024	
Number of measurements of entire course: 2 Course Configuration: out and back	
Elevation (meters above sea level) Start 3.96 Finish 3.9	6 Lowest <u>2.74</u> Highest <u>5.49</u>
Straight line distance between start and finish <u>0.0m</u>	Drop 0.00 m/km Separation 0.00 %
Type of surface: Paved 100 % Dirt 0 % Gravel 0	% Grass <u>0</u> % Track <u>0</u> %
Effective date of certification: November 20, 2024	Certification code: NY24042DNB
N	ote to Race Director: Use this Certification Code
in	all public announcements relating to your race.

Be It Officially Noted That

Based on examination of data provided by the above named measurer, the course described above and in the map attached is hereby certified as reasonably accurate in measurement according to the standards adopted by the Road Running Technical Council. If any changes are made to the course, this certification becomes void, and the course must then be recertified.

Verification of Course --- In the event a National Open Record is set on the course, or at the discretion of USA Track & Field, a verification measurement may be required to be performed by a member of the Road Running Technical Council. If such a remeasurement shows the course to be short, then all pending records will be rejected and the course certification will be cancelled.

This certification expires on December 31 of the year: | 2034

AS NATIONALLY CERTIFIED BY:

Date: November 25, 2024

Diana Bean - USATF/RRTC Certifier - 180 W. Lake Road, Brackney PA 18812 (607) 240-9858 - dbean0120@gmail.com

Run Rockaway Beach RTC 5K 2024

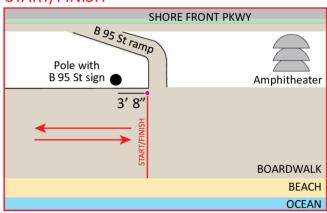
5.0 KM - Queens, NY

ROAD USE (shortest possible route within these) Full width of boardwalk - street-side railing to beach-side benches.

All landmarks described from the runner's perspective as the course is run.



START/FINISH



START/FINISH

On Rockaway Boardwalk at Beach 95th St, even with west edge of entrance ramp railing; also 3' 8" before/east of pole on right with B 95 St sign.

40.583361, -73.815722

Note: Races may use boardwalk entrance ramp for actual start/finish. Measurement taken from boardwalk to ensure operational adjustments will not shorten the course.

On Rockaway Boardwalk, 56' 8" before/east of pole with B 113 St sign, on the right.

40.578694, -73.833389

TURNAROUND

On Rockaway Boardwalk, 108' past/west of pole with B 124 St sign, on the right.

40.575278, -73.842806

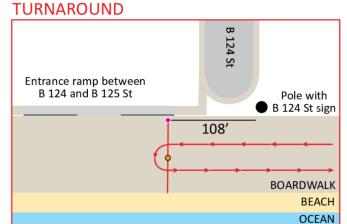
2 MILE

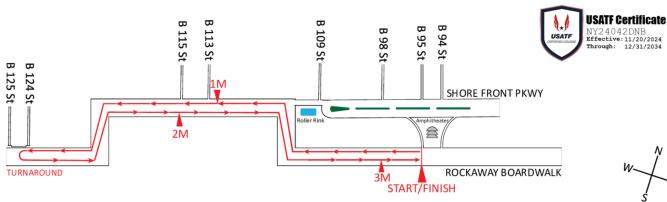
On Rockaway Boardwalk, 64' 2" before/west of pole with B 115 St sign, on the left.

40.578028, -73.835194

On Rockaway Boardwalk, even with the 2nd black light pole east of B 98 St on the left; also even with the perpendicular edge of La Cevicheria on left.

40.582806, -73.817611







ATLANTIC OCEAN